THE COASTAL PLAINS AND INDIAN ISLANDS

Dr. Tushar Mandal Assistant Professor in Geography Saltora N. C. College, Saltora, Bankura, W.B.

Email: tushargeoindia@gmail.com

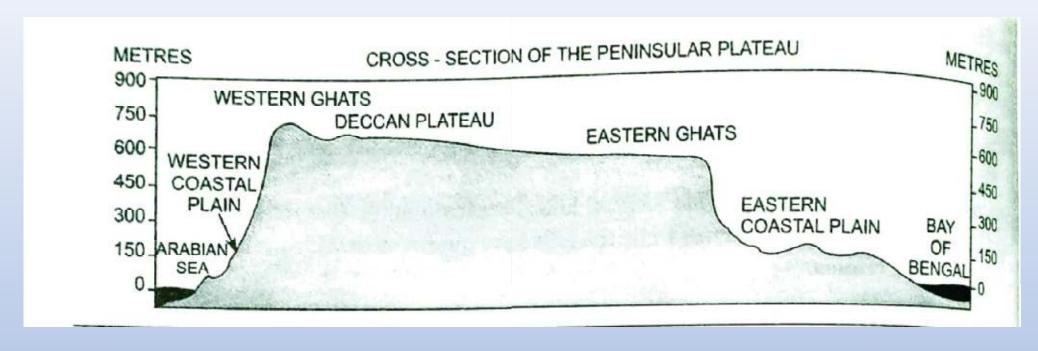


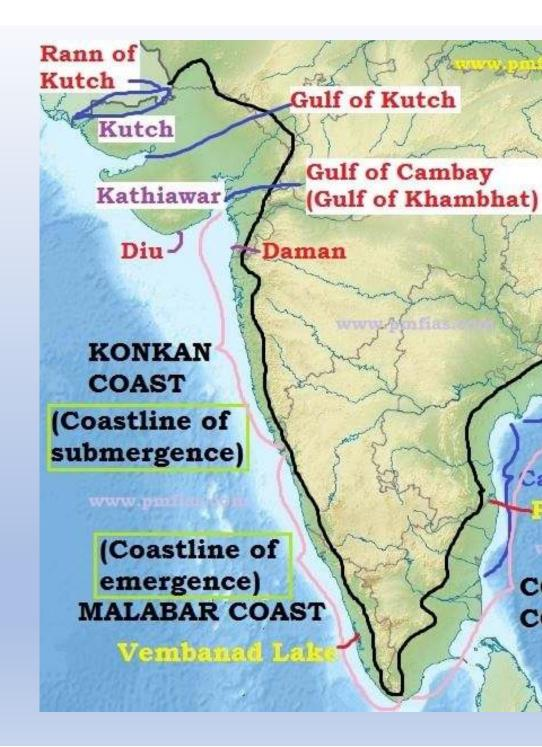
Fig: Cross section of the Peninsular Plateau Source: Khullar, D. R. (2021). ISC Geography of India. Kalyani Publishers

West Costal Plain

- 1. Kutch Peninsula
- Kathiawara Peninsula
- 3. Gujrat Plain
- 4. Konkon Costal Plain
- 5. Malabar Costal Plain

* Kannad Costal Plain: from Goa to Mangalor

Image Source: pmfias.com



1. Kutch Peninsula

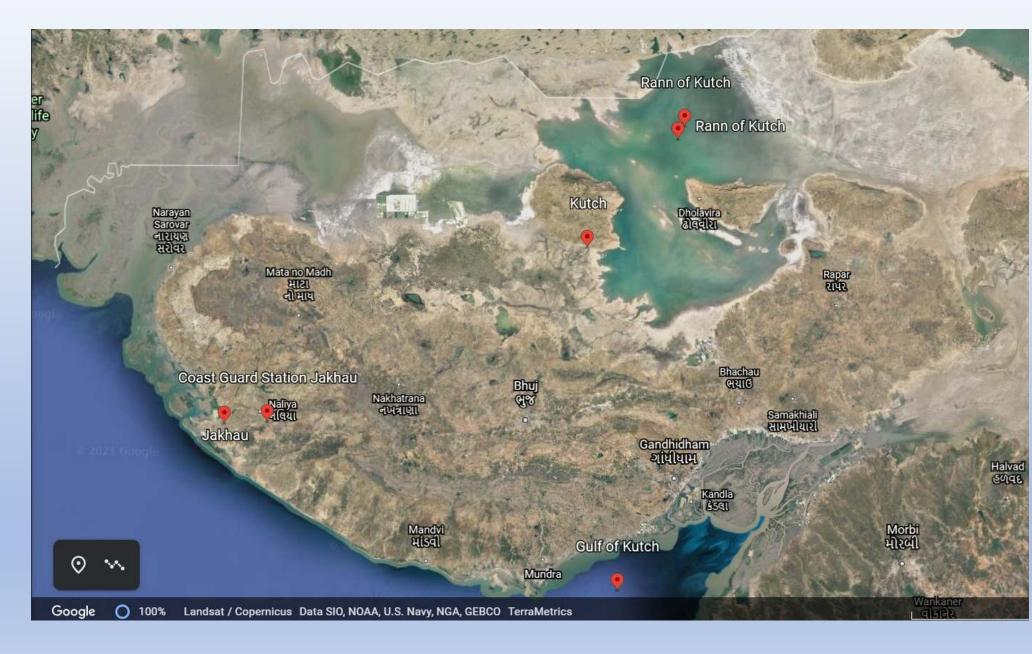


Image Source: Google Map

Kathiawar Peninsula

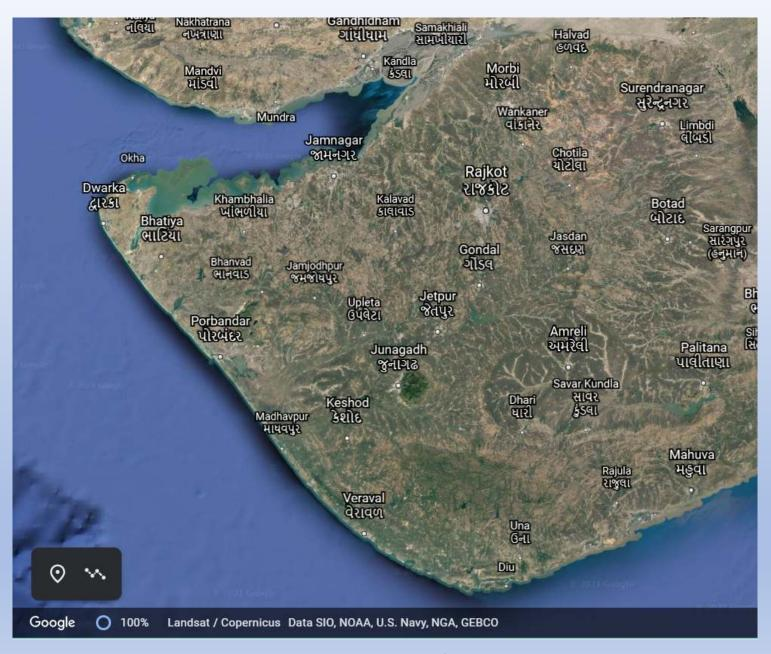


Image Source: Google Map

3. Gujrat Plain

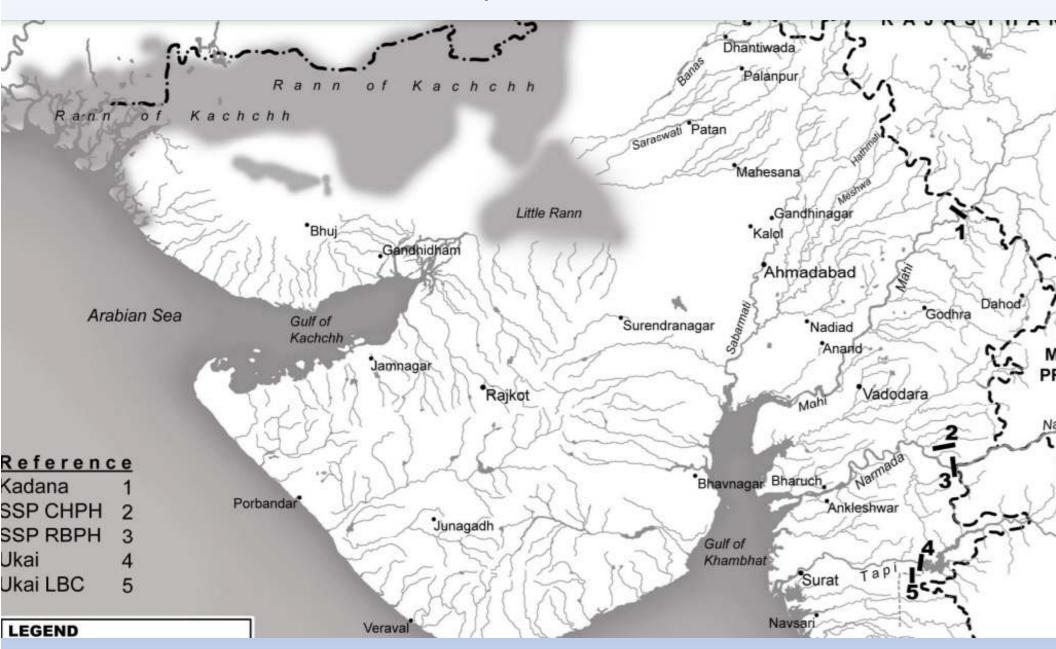


Image Source: Internet

Mouth of Tapti River



Image Source: Google Map



4. Konkon coastal plain, Maharastra

Image Source: Internet

Wave cut Platform, Dona Paula beach, Goa

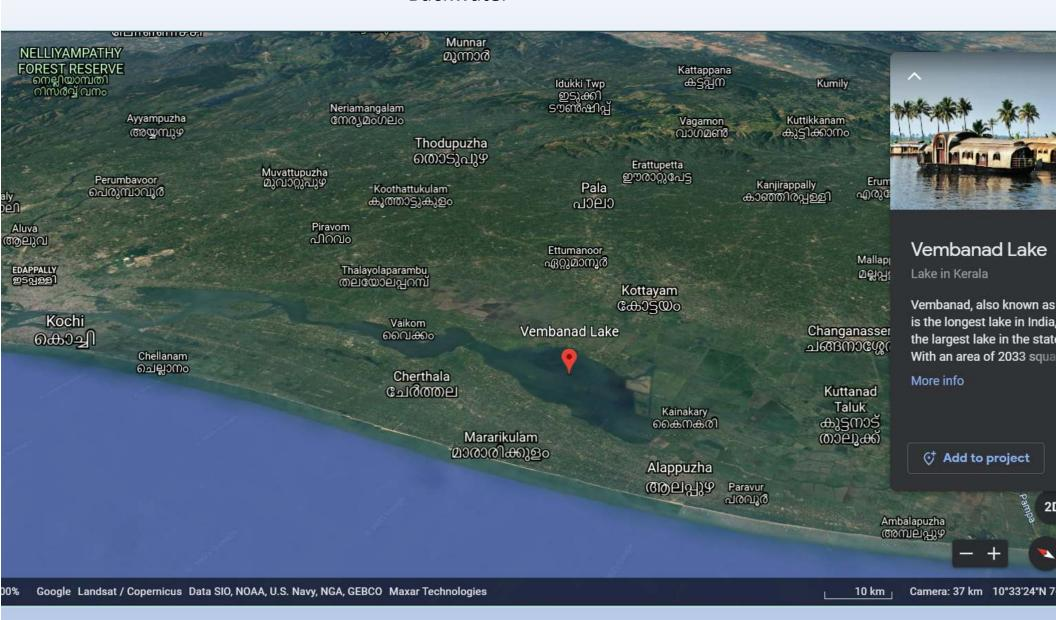


Image Source: goaholidays.com

5. Malabar Costal Plain



Backwater



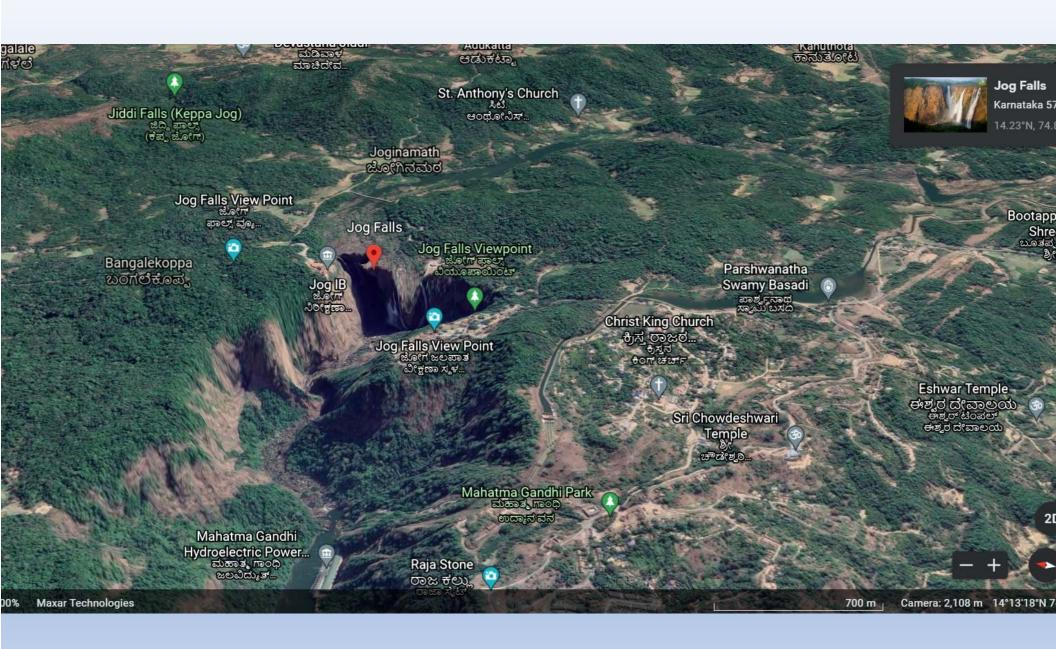


Image Source: Google Map

ast Coastal Plain

- Utkal Plain
- Andhra Plain
- Coramandal Plain

Northern Circars: From Mahanadi delta to

Krishna Delta

Carnatic Plains: Fromm Krishna to Cauvery river

delta

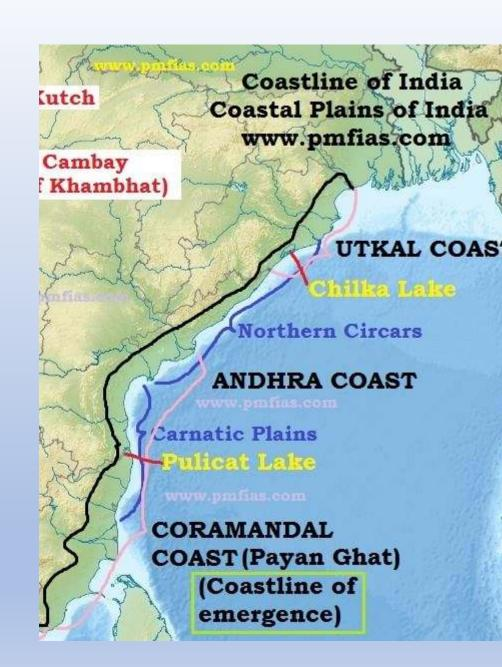
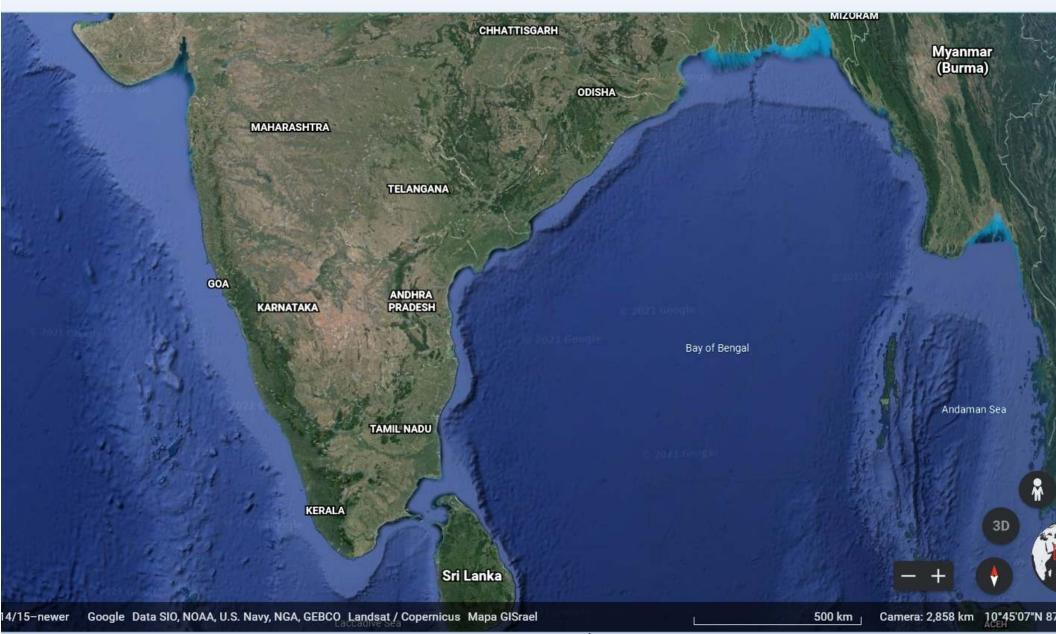


Image Source: pmfias.com

Difference Between Western and Eastern Coastal Areas



1. Utkal Plain

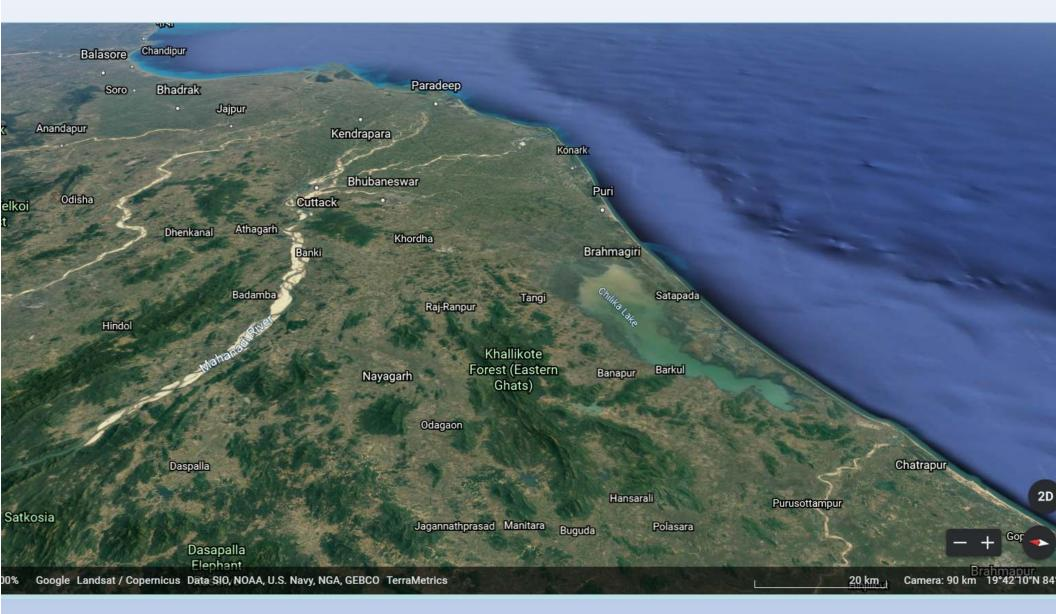


Image Source: Google Map

2. Andhra Coastal Plain

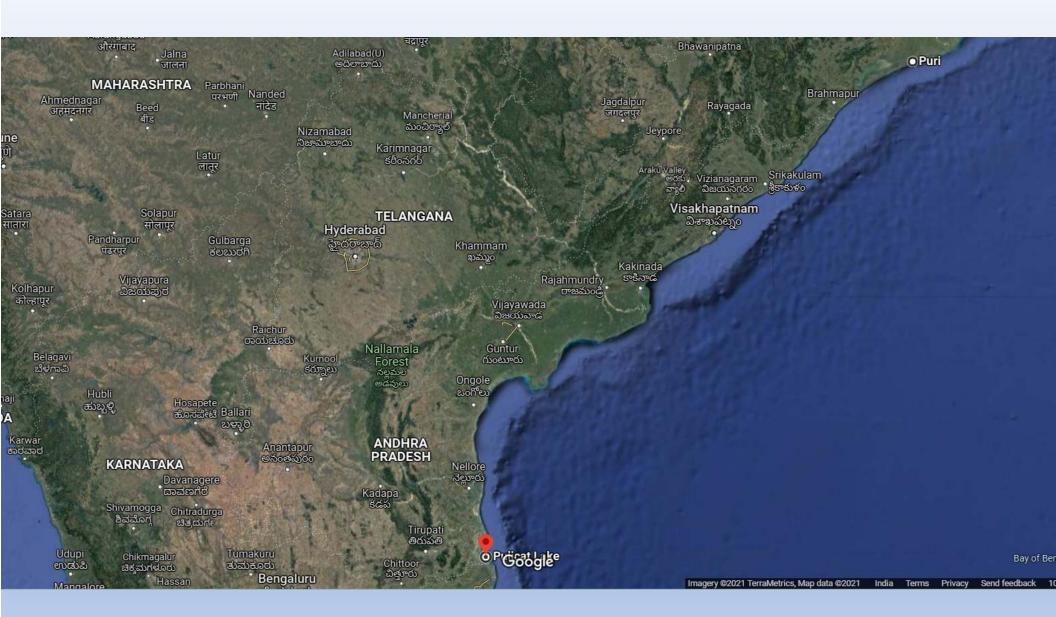
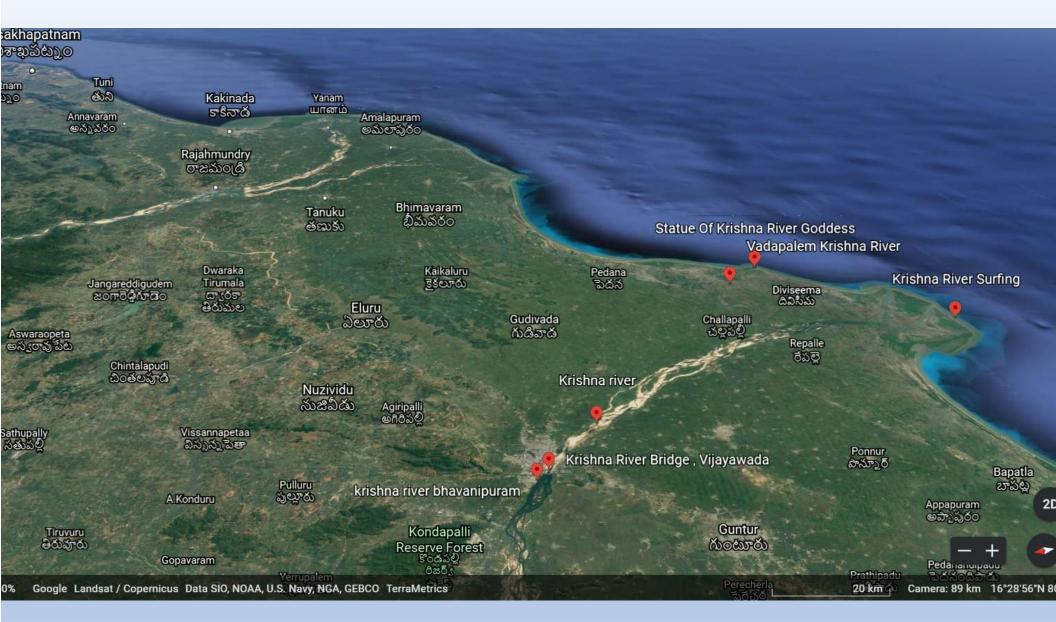


Image Source: Google Map

Mouth of Godavari and Krishna river



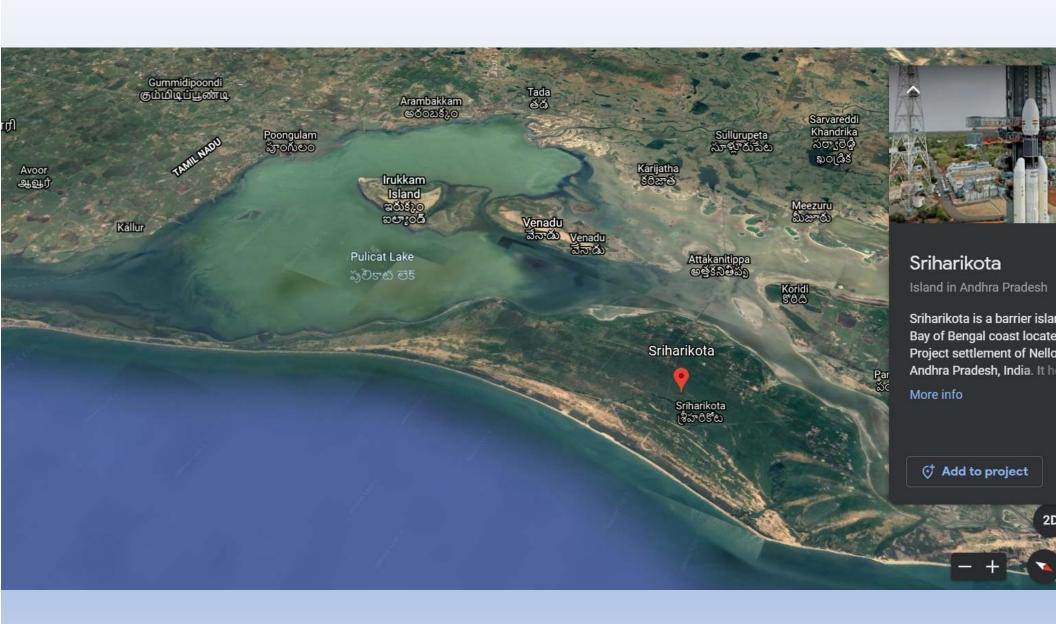


Image Source: Google Map

3. Coramandal Plain

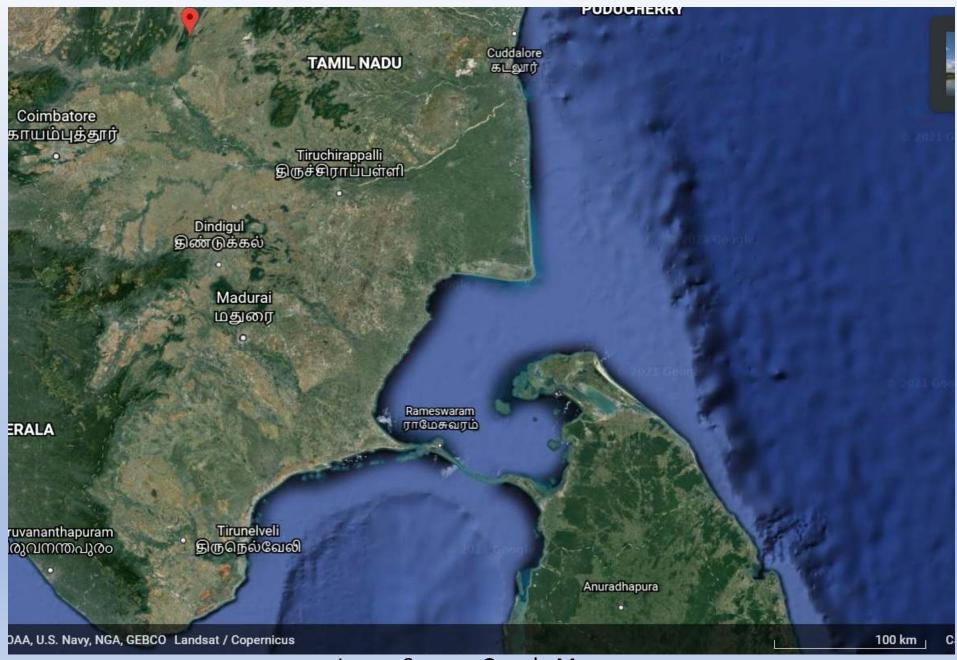
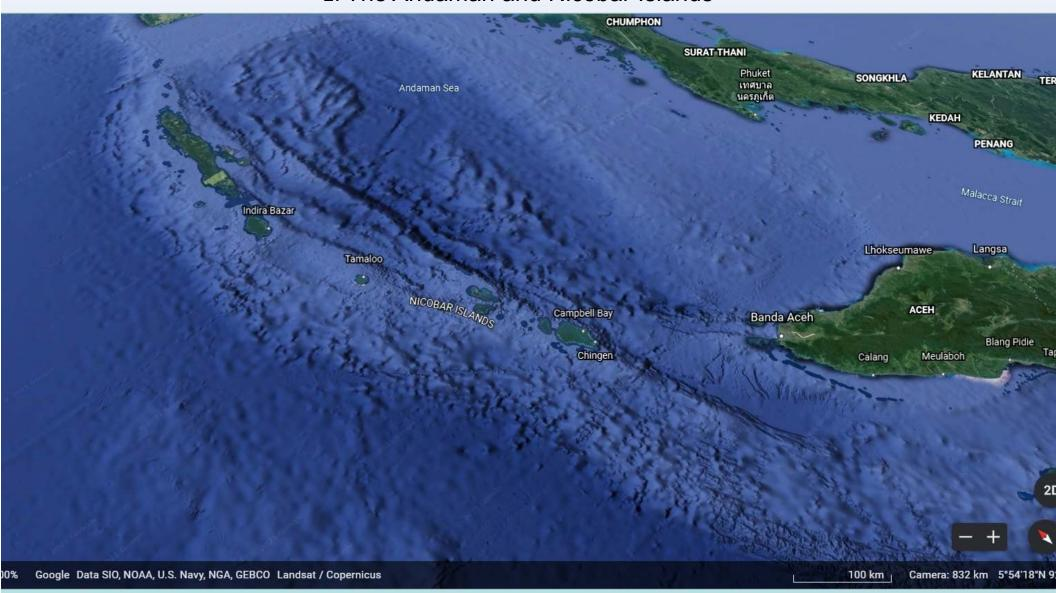


Image Source: Google Map

The Indian Island

1. The Andaman and Nicobar Islands



2. Lakshadweep Islands

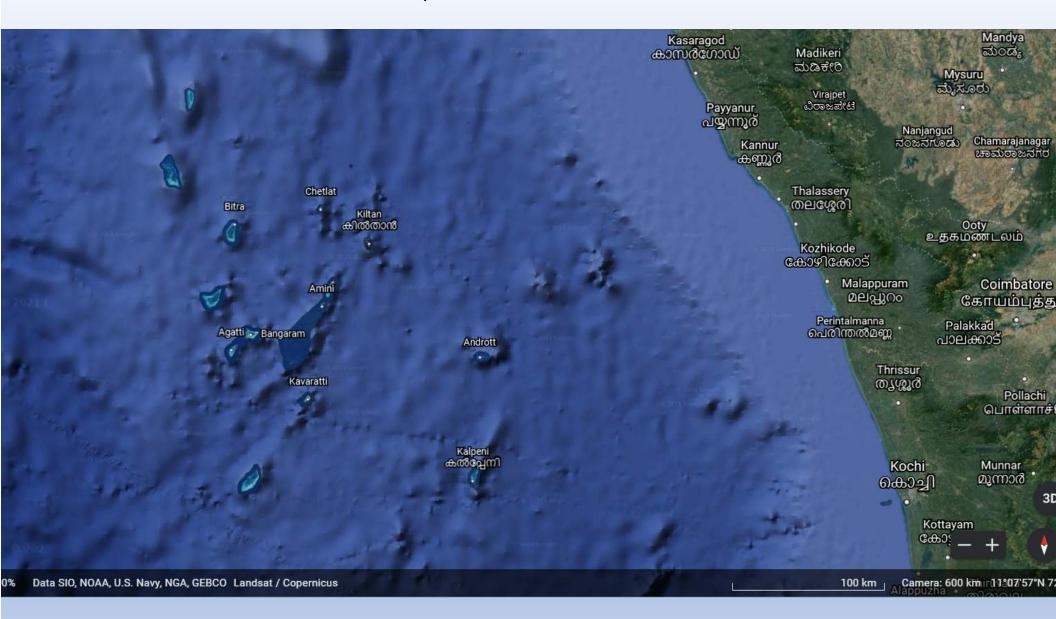
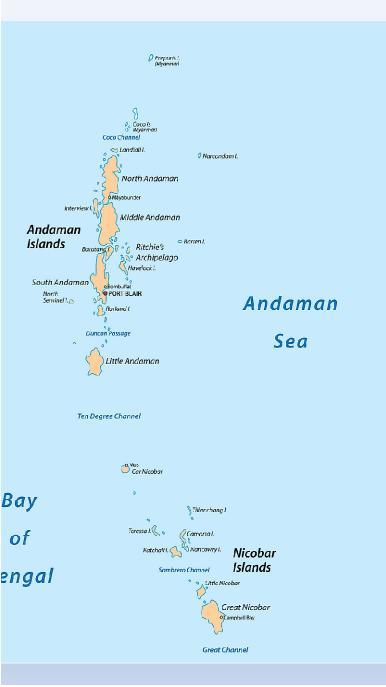


Image Source: Google Map

The Indian Islands



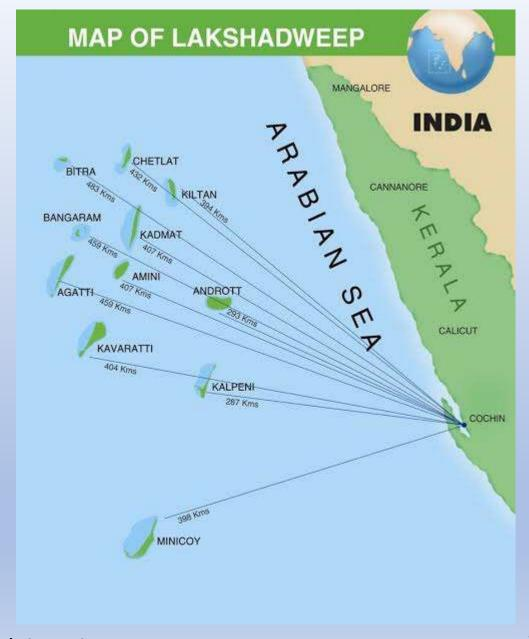


Image Source: Internet

Thank You!